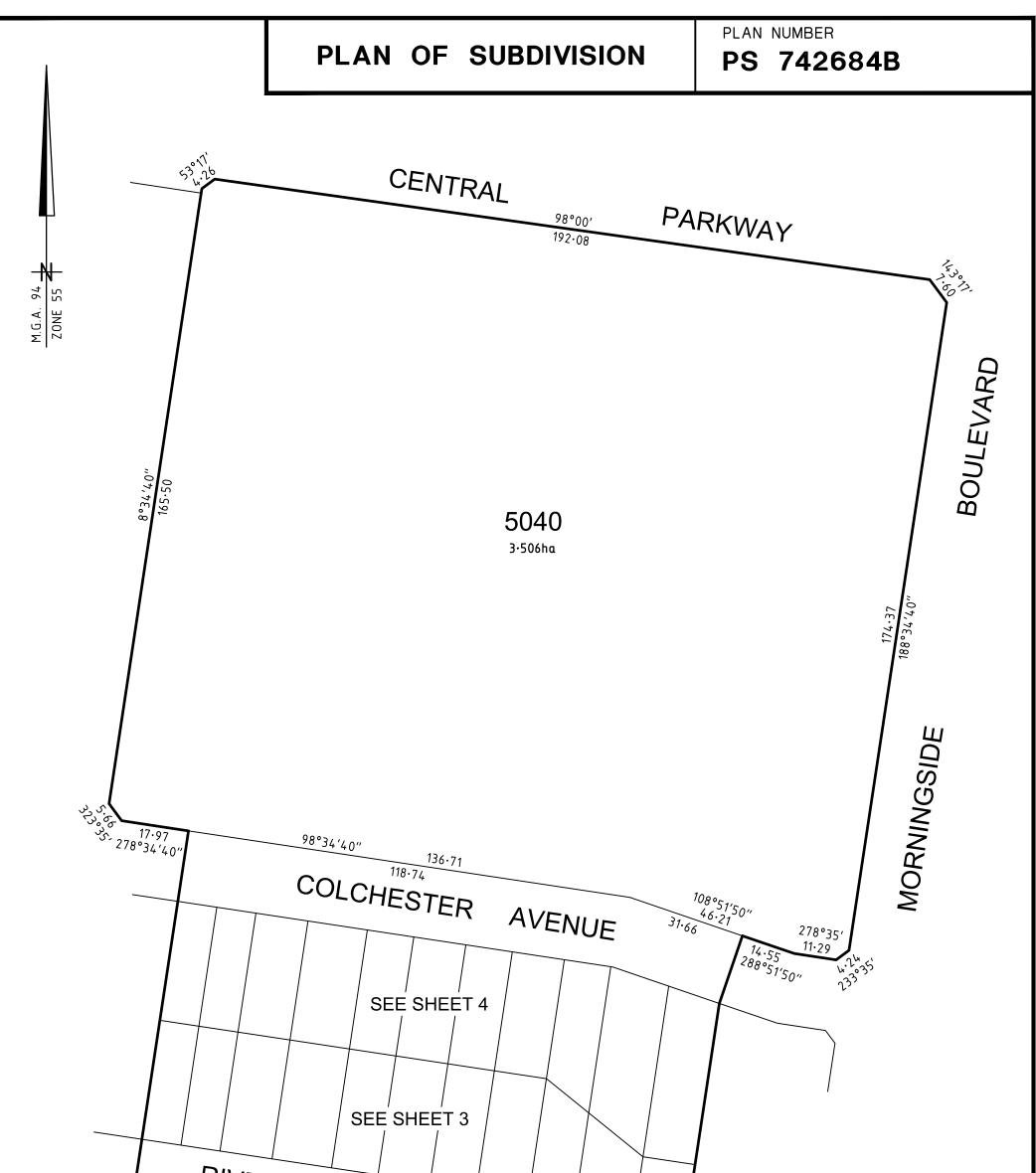
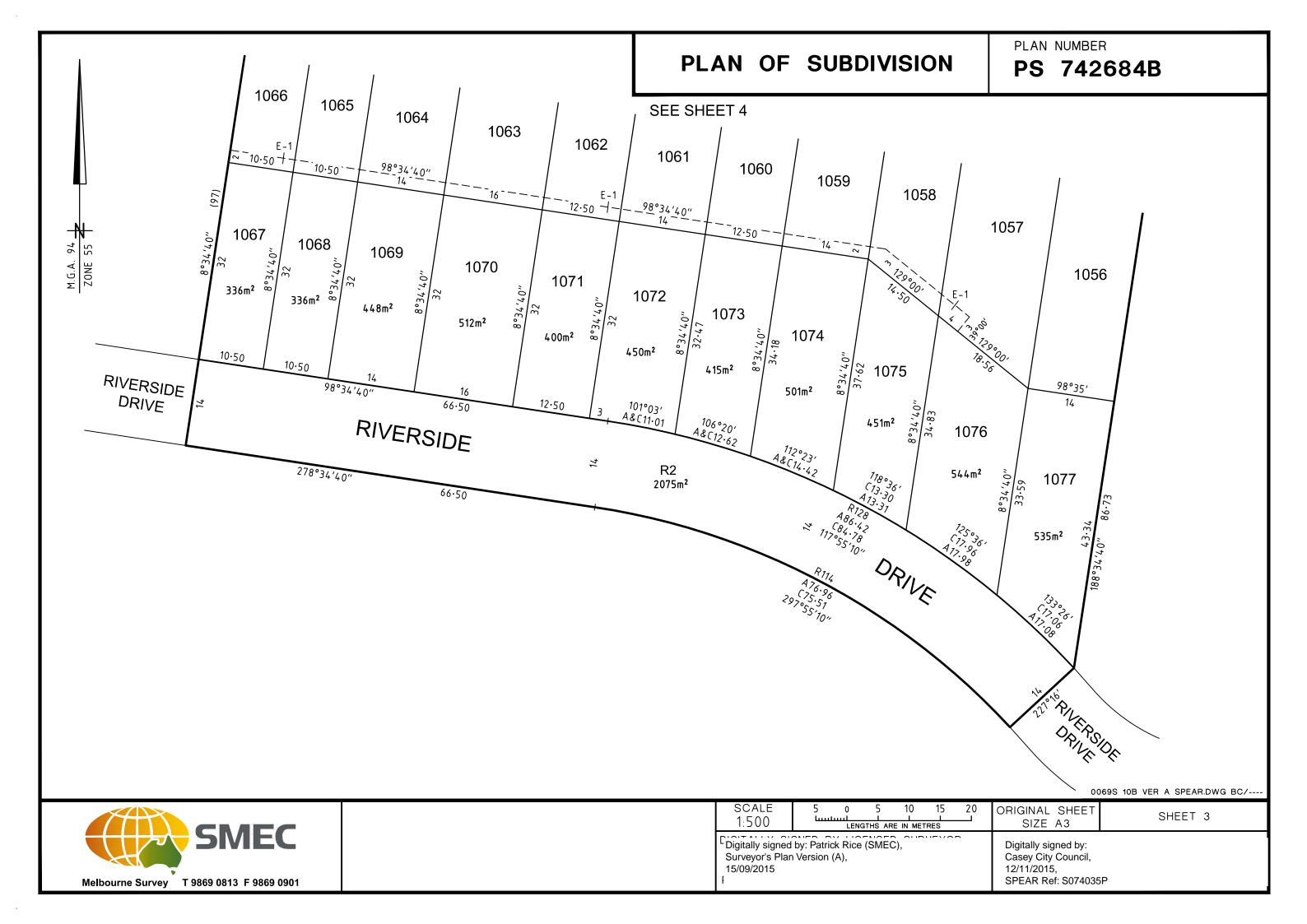
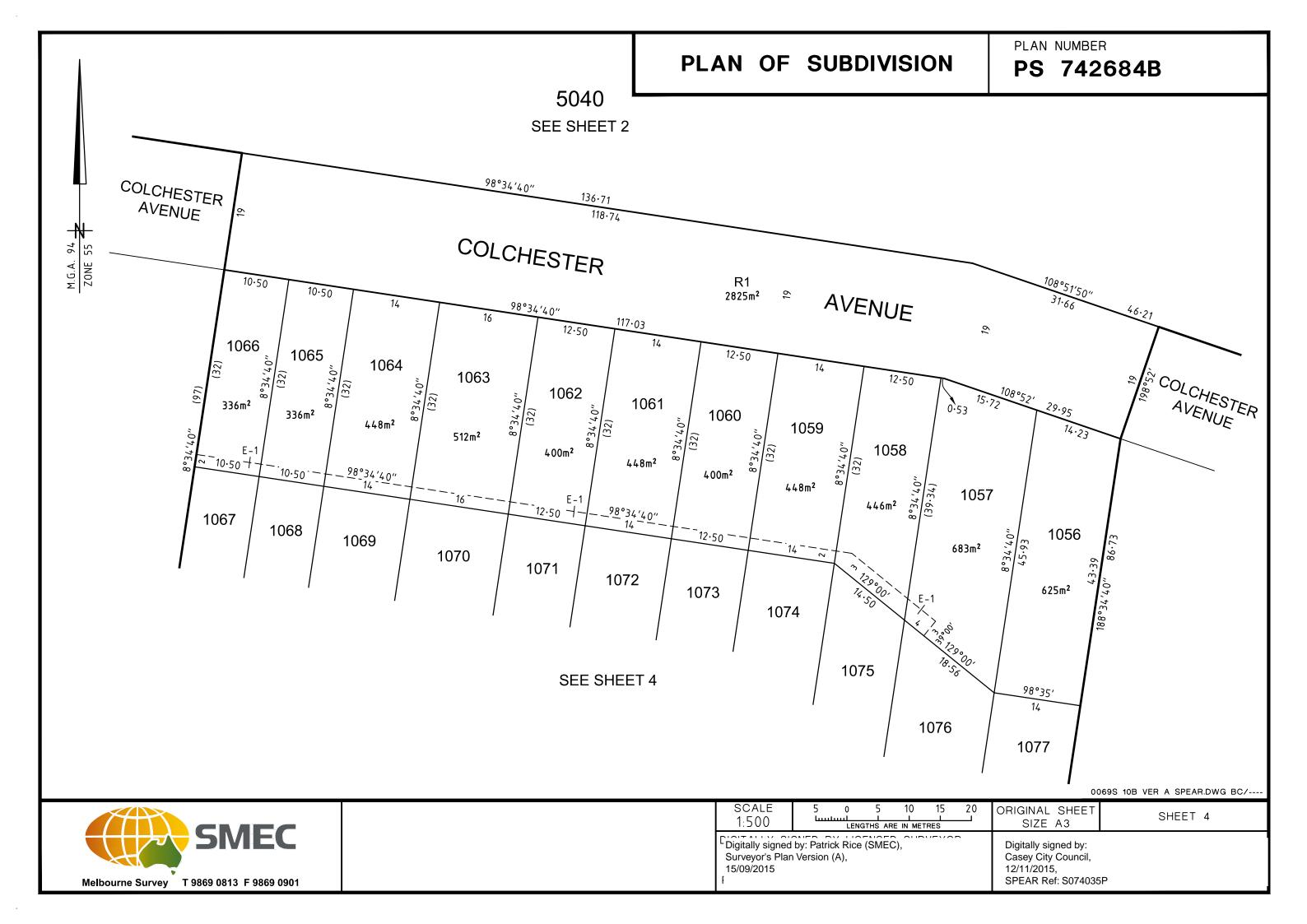
				LV USE ONLY	PLAN NUMBE	R
PLAN OF SUBDIVISIO		ON	EDITION	PS 742		
				Council Name: Casey City Council		
LOCATION OF LAND PARISH: LYNDHURST			Council Name: Casey City Council Council Reference Number: SubA00325/15 Planning Permit Reference: PLNA00626/12			
TOWNSHIP: -			SPEAR Reference Number: S074035P			
SECTION: -	-			Certification		
CROWN ALLOT	TMENT: -			This plan is certified under section 6 of the Subdivision Act 1988 Public Open Space		
CROWN PORTI				A requirement for public open space under section 18 of the Subdivision Act 1988		
				Has been made and the requirement has been satisfied for: lots excluding Lot 5040 at Certification		
TITLE REFEREN	NCES: Vol. Fol.			Digitally signed by: Michel	Annette Scarlett for Case	ey City Council on 12/11/2015
LAST PLAN RE	EFERENCE/S: PS742678	8V LOT 5038				
POSTAL ADDR (At time of su						
MGA94 Co-ordina (of approx cen land in plan)		00				
VES	STING OF ROADS AND	D/OR RESERVI	ES		NOTATION	S
IDENTIFIER		CIL/BODY/PE		LOTS 1 TO 1055 HAVE	BEEN OMITTED FROM	THIS PLAN.
ROAD R1 ROAD R2		SEY CITY COUNC SEY CITY COUNC		FOR RESTRICTIONS A	AND B AFFECTING LOT	S 1055 TO 1077 SEE
				SHEET 5 TO 8.		
				4		
		NS		-		
	N DOES NOT APPLY	NS		-		
STAGING This is,		NS		-		
STAGING This is, Plannin SURVEY. THIS PL <i>I</i>	N DOES NOT APPLY Fis not a staged subdivision. ng permit No. AN IS /IS NOT BASED ON SI					
STAGING This is, Plannin SURVEY. THIS PL <i>I</i>	N DOES NOT APPLY Fis not a staged subdivision. ng permit No. AN IS /IS NOT BASED ON SI			-		
STAGING This is, Plannin SURVEY. THIS PL <i>I</i> THIS IS A SPEAR	N DOES NOT APPLY Fis not a staged subdivision. ng permit No. AN IS /IS NOT BASED ON SI R PLAN.					
STAGING This is, Plannin SURVEY. THIS PLA THIS IS A SPEAR QUARTER	N DOES NOT APPLY Fis not a staged subdivision. ng permit No. AN IS /IS NOT BASED ON SI R PLAN.		22 Lots			
STAGING This is, Plannin SURVEY. THIS PL <i>I</i> THIS IS A SPEAR	N DOES NOT APPLY Fis not a staged subdivision. ng permit No. AN IS /IS NOT BASED ON SI R PLAN.		22 Lots EASEMENT INF	ORMATION		0069S 10B VER A SPEAR.DWG BC/
STAGING This is, Plannin SURVEY. THIS PLA THIS IS A SPEAR QUARTER 1.491ha	N DOES NOT APPLY Fis not a staged subdivision. ng permit No. AN IS /IS NOT BASED ON SI R PLAN.	URVEY.	EASEMENT INF		ement (Road)	0069S 10B VER A SPEAR.DWG BC/
STAGING This is, Plannin SURVEY. THIS PLA THIS IS A SPEAR QUARTER 1.491ha LEGEND A-A	N DOES NOT APPLY His not a staged subdivision. ng permit No. AN IS /IS NOT BASED ON SI PLAN. RS 10B	URVEY. t E-Encumbe	EASEMENT INF		ement (Road)	0069S 10B VER A SPEAR.DWG BC/
STAGING This is/ Plannin SURVEY. THIS PLA THIS IS A SPEAR QUARTER 1.491ha LEGEND A-A	N DOES NOT APPLY His not a staged subdivision. ng permit No. AN IS /IS NOT BASED ON SI PLAN. RS 10B	URVEY.	EASEMENT INF		ement (Road) Land Benefited	
STAGING This is/ Plannin SURVEY. THIS PLA THIS IS A SPEAR QUARTER 1.491ha _EGEND A-A	N DOES NOT APPLY His not a staged subdivision. ng permit No. AN IS /IS NOT BASED ON S PLAN. R S 10B Appurtenant Easemen	URVEY. t E-Encumbe	EASEMENT INF ering Easement	R-Encumbering Ease		I/In Favour Of
STAGING This is/ Plannin SURVEY. THIS PLA THIS IS A SPEAR QUARTER 1.491ha LEGEND A-A Easement Reference	DOES NOT APPLY Fis not a staged subdivision. ng permit No. AN IS /IS NOT BASED ON S PLAN. R S 10B Appurtenant Easemen Purpose	URVEY. t E-Encumbe Width (Metres)	EASEMENT INF ering Easement Origin	R-Encumbering Ease	Land Benefited	I/In Favour Of
STAGING This is/ Plannin SURVEY. THIS PLA THIS IS A SPEAR QUARTER 1.491ha LEGEND A-A Easement Reference	DOES NOT APPLY Fis not a staged subdivision. ng permit No. AN IS /IS NOT BASED ON S PLAN. R S 10B Appurtenant Easemen Purpose	URVEY. t E-Encumbe Width (Metres)	EASEMENT INF ering Easement Origin	R-Encumbering Ease	Land Benefited	I/In Favour Of
STAGING This is/ Plannin SURVEY. THIS PLA THIS IS A SPEAR QUARTER 1.491ha LEGEND A-A Easement Reference	DOES NOT APPLY Fis not a staged subdivision. ng permit No. AN IS /IS NOT BASED ON S PLAN. R S 10B Appurtenant Easemen Purpose	URVEY. t E-Encumbe Width (Metres)	EASEMENT INF ering Easement Origin	R-Encumbering Ease	Land Benefited	I/In Favour Of
STAGING This is/ Plannin SURVEY. THIS PLA THIS IS A SPEAR QUARTER 1.491ha LEGEND A-A Easement Reference	DOES NOT APPLY Fis not a staged subdivision. ng permit No. AN IS /IS NOT BASED ON S PLAN. R S 10B Appurtenant Easemen Purpose	URVEY. t E-Encumbe Width (Metres)	EASEMENT INF ering Easement Origin	R-Encumbering Ease	Land Benefited	I/In Favour Of
STAGING This is/ Plannin SURVEY. THIS PLA THIS IS A SPEAR QUARTER 1.491ha LEGEND A-A Easement Reference	DOES NOT APPLY Fis not a staged subdivision. ng permit No. AN IS /IS NOT BASED ON S PLAN. R S 10B Appurtenant Easemen Purpose	URVEY. t E-Encumbe Width (Metres)	EASEMENT INF ering Easement Origin	R-Encumbering Ease	Land Benefited	I/In Favour Of
STAGING This is/ Plannin SURVEY. THIS PLA THIS IS A SPEAR QUARTER 1.491ha LEGEND A-A Easement Reference	DOES NOT APPLY Fis not a staged subdivision. ng permit No. AN IS /IS NOT BASED ON S PLAN. R S 10B Appurtenant Easemen Purpose	URVEY. t E-Encumbe Width (Metres)	EASEMENT INF ering Easement Origin	R-Encumbering Ease	Land Benefited	I/In Favour Of
STAGING This is/ Plannin SURVEY. THIS PLA THIS IS A SPEAR QUARTER 1.491ha LEGEND A-A Easement Reference	DOES NOT APPLY Fis not a staged subdivision. ng permit No. AN IS /IS NOT BASED ON S PLAN. R S 10B Appurtenant Easemen Purpose	URVEY. t E-Encumbe Width (Metres)	EASEMENT INF ering Easement Origin	R-Encumbering Ease	Land Benefited	I/In Favour Of
STAGING This is/ Plannin SURVEY. THIS PLA THIS IS A SPEAR QUARTER 1.491ha LEGEND A-A Easement Reference	DOES NOT APPLY Fis not a staged subdivision. ng permit No. AN IS /IS NOT BASED ON S PLAN. R S 10B Appurtenant Easemen Purpose	URVEY. t E-Encumber Width (Metres) SEE PLAN	EASEMENT INF ering Easement Origin THIS PLAN	R-Encumbering Ease	Land Benefited SOUTH EAST WA	I/In Favour Of TER CORPORATION
STAGING This is/ Plannin SURVEY. THIS PLA THIS IS A SPEAR QUARTER 1.491ha LEGEND A-A Easement Reference	DOES NOT APPLY H DOES NOT APPLY H IS A staged subdivision. AN IS A IS A NOT BASED ON SI PLAN. RS 10B Appurtenant Easemen Purpose SEWERAGE	URVEY. t E-Encumber Width (Metres) SEE PLAN	EASEMENT INF ering Easement Origin	R-Encumbering Ease	Land Benefited	TER CORPORATION
STAGING This is/ Plannin SURVEY. THIS PLA THIS IS A SPEAR QUARTER 1.491ha LEGEND A-A Easement Reference	DOES NOT APPLY Fis not a staged subdivision. ng permit No. AN IS /IS NOT BASED ON S PLAN. R S 10B Appurtenant Easemen Purpose	URVEY. URVEY. t E-Encumber Width (Metres) SEE PLAN SEE PLAN SEE PLAN	EASEMENT INF ering Easement Origin THIS PLAN	R-Encumbering Ease	Land Benefited SOUTH EAST WAT	I/In Favour Of TER CORPORATION



RIVERSIDE	DRIVE	0069S 10B VER A SPEAR.DWG BC/
	SCALE 10 0 10 20 30 40 1:1000 LENGTHS ARE IN METRES	ORIGINAL SHEET SIZE: A3 SHEET 2
Melbourne Survey T 9869 0813 F 9869 0901	[[] Digitally signed by: Patrick Rice (SMEC), Surveyor's Plan Version (A), 15/09/2015	Digitally signed by: Casey City Council, 12/11/2015, SPEAR Ref: S074035P





PLAN NUMBER

CREATION OF RESTRICTION "A"

The following restriction is to be created upon registration of Plan of Subdivision No. PS 742684B (Plan of Subdivision) by way of a restrictive covenant and as a restriction as defined in the Subdivision Act 1988 (Vic).

BURDENED LOT No.	BENEFITING LOTS
1056	1057, 1077
1057	1056, 1058, 1076
1058	1057, 1059, 1075
1059	1058, 1060, 1074
1060	1059, 1061, 1073
1061	1060, 1062, 1072
1062	1061, 1063, 1071
1063	1062, 1064, 1070
1064	1063, 1065, 1069
1065	1064, 1066, 1068
1066	1065, 1067

BURDENED LOT No.	BENEFITING LOTS
1067	1066, 1068
1068	1065, 1067, 1069
1069	1064, 1068, 1070
1070	1063, 1069, 1071
1071	1062, 1070, 1072
1072	1061, 1071, 1073
1073	1060, 1072, 1074
1074	1059, 1073, 1075
1075	1058, 1074, 1076
1076	1057, 1075, 1077
1077	1056, 1076

DESCRIPTION OF RESTRICTION

The registered proprietor or proprietors for the time being of any lot burdened on the Plan of Subdivision except in the case of a Lot with an area less than 250m² shall not-

- 1. Except with the written consent of the Responsible Authority, construct, erect or allow construction or erection of any dwelling or garage or garage or any part of any dwelling or garage encroaching in whole or in part into the area indicated by the Building Exclusion Zones as shown on the Building Envelope Plan on Inst. PS 742684B of this Plan of Subdivision unless it is:
 - an encroachment by eaves, balconies, bay windows, open verandas, porticos or pergolas by no more than
 1.5 metres into the front setback where that setback is greater than 4m
 - ii) an encroachment by eaves, balconies, bay windows, open verandas, porticos or pergolas by no more than 0.6m metres into the side setback.
- 2. build or allow to be built on a lot, other than those lots identified as a multi-dwelling lot on the Building Envelope Plan on Inst. PS 742684B of this Plan of Subdivision, more than one private dwelling house together with the usual outbuildings.
- 3. build or allow to be built a dwelling house or commercial building which does not include fittings and connections to the South East Water recycled pipeline, as specified by South East Water, to allow toilet flushing and garden irrigation for any of the land contained in the Plan of Subdivision.
- 4. build or allow to be built return fencing which is higher than 1.8m or less than 840mm behind the principal building frontage or build or allow to be built side boundary fencing forward of the main front building line or 9 metres from the principal frontage, which is lesser, except where the side boundary forms the rear boundary of an adjacent lot.
- 5. on a corner allotment, build or allow to be built, side boundary fencing on the secondary street frontage which is solid fencing with a transparency of less than 30%, greater than 1.2 metres and which exceeds 40% of the secondary street frontage.
- 6. build or allow to be built a garage without further written consent of the Responsible Authority which:
 - (i) is setback less than 840mm behind the front wall of the dwelling and a minimum of 5.5 metres from the street;
 - (ii) has an opening more than 40% of the lot width unless in the case of a dwelling of 2 or more storeys on a lot with an area between 250 and 300 square metres whereby the garage opening must not exceed 25 percent of the area of the front facade of the dwelling with the area of the front of the facade measured from a 2 dimensional (2D) elevation plan excluding any area of the roof of the dwelling.

Expiry:

The restrictions 6(i) and 6(ii) inclusive do not apply in the event that a Planning Permit has been granted by the Responsible Authority for the development of more than one dwelling on those lots identified as a multi dwelling lot on the Building Envelope Plan on Instrument PS 742684B.

The restrictions specified above in paragraphs (1) to (6) inclusive shall cease to burden any lot on the plan of subdivision with effect from 25 years from the date of registration of this plan of subdivision.

 Melbourne Survey
 T 9869 0813 F 9869 0901

 ORIGINAL SHEET
 SHEET 5

 Digitally signed by: Patrick Rice (SMEC), Surveyor's Plan Version (A), 15/09/2015
 Digitally signed by: Casey City Council, 12/11/2015, SPEAR Ref: S074035P

PLAN NUMBER **PS 742684B**

CREATION OF RESTRICTION "B"

The following restriction is to be created upon registration of Plan of Subdivision No. PS 742684B (Plan of Subdivision) by way of a restrictive covenant and as a restriction as defined in the Subdivision Act 1988 (Vic).

BURDENED LOT No.	BENEFITING LOTS
1056	1057, 1077
1057	1056, 1058, 1076
1058	1057, 1059, 1075
1059	1058, 1060, 1074
1060	1059, 1061, 1073
1061	1060, 1062, 1072
1062	1061, 1063, 1071
1063	1062, 1064, 1070
1064	1063, 1065, 1069
1065	1064, 1066, 1068
1066	1065, 1067

BURDENED LOT No.	BENEFITING LOTS
1067	1066, 1068
1068	1065, 1067, 1069
1069	1064, 1068, 1070
1070	1063, 1069, 1071
1071	1062, 1070, 1072
1072	1061, 1071, 1073
1073	1060, 1072, 1074
1074	1059, 1073, 1075
1075	1058, 1074, 1076
1076	1057, 1075, 1077
1077	1056, 1076

DESCRIPTION OF RESTRICTION

Except with the written consent of Peet Cranbourne Syndicate Ltd ('Peet') or in all other instances with the written consent of of each and every registered proprietor of a relevant benefiting lot on the Plan of Subdivision, the registered proprietor or proprietors for the time being of any burdened lot on the Plan of Subdivision **shall not**:

- 1. build or allow to be built a dwelling house which is not constructed:
 - (i) to face the primary street frontage;
 - (ii) with an entry which is visible from the primary street;
 - (iii) with an entry with direct access to the house from the primary street frontage;
 - (iv) with a covered entry feature visible from the street frontage;
 - (v) with a variety of material finishes (minimum of two) on the front facade, with no one material comprising more than 80% of the front facade;
 - (vi) with materials incorporated into the front facade returning a minimum of 840mm along the sides of the house;

			ORIGINAL SHEET SIZE: A3	SHEET 6
SIVIEC	Digitally signed Surveyor's Plar 15/09/2015	by: Patrick Rice (SMEC), Version (A),	Digitally signed by: Casey City Council, 12/11/2015,	
Melbourne Survey T 9869 0813 F 9869 0901			SPEAR Ref: S074035F	P

1. (cont.)

- (vii) with window frame styles, colour and glazing complimenting the overall colour palette of the house;
- (viii) with any windows on each storey on the front facade having matching head and sill heights;
- (ix) with any security doors complimentary to the front facade design;
- (x) with external lighting baffled to minimise light intrusion to adjoining neighbours;
- (xi) cabled and equipped with optic fibre cabling in accordance with the NBN Co In-Home Wiring Guide or as otherwise specified by NBN Co from time to time;
- (xii) with a roof of metal sheeting or roof tiles (which must complement the style of the dwelling house and match (or be very similar to) the approved colour scheme as listed in the Quarters Design Guidelines and, in the case of roof tiles, be low profile terra-cotta or concrete roof tiles or slates or shingles) and at a pitch not less than 22 degrees for a dwelling house;
- (xiii) with gable ends (if any) which are contemporary and have no ornate decorations or period detail;
- (xiv) where on an allotment with eaves, eaves of less than 450mm; and
- (xv) where on a corner allotment, with a front facade designed to address both the primary and secondary street with a similar scheme.
- 2. build or allow to be built a dwelling house with an identical facade to another dwelling house, unless such dwelling house is separated by a minimum of three dwelling houses in each direction.
- 3. build or allow to be built a dwelling house which is of a period reproduction style.
- 4. build or allow to be built a dwelling house with a full face brick facade.
- 5. build or allow to be built a dwelling house containing tinted windows or any leadlight or stained glass features.
- 6. build or allow to be built a dwelling house, including outbuildings, with external antennas or satellite dishes that are visible from the street, unless not practicable.
- 7. on a corner allotment, build or allow to be built, side boundary fencing on the secondary street frontage other than the Quarters Premium fencing as detailed in the Quarters Building Design Guidelines.
- 8. build or allow to be built a front fence.
- 9. build or allow to be built, side and rear boundary fencing which is higher than 1.8m.
- 10. build or allow to be built a dwelling house on a lot with an area greater than 300m without making provision for the planting of a canopy tree of an appropriate species within either the front setback or rear yard, to the satisfaction of Casey City Council.
- 11. build or allow to be built more than one driveway on a lot, which driveway must not:
 - (i) cover more than 40% of the overall area of the front yard;
 - (ii) be set less than 300mm off any side boundary;
 - (iii) be circular;
 - (iv) be built from any material other than pavers, exposed aggregate or coloured concrete;
 - (v) be a colour that does not compliment the building;
 - (vi) be constructed other than in accordance with specifications detailed by Casey City Council.
- 12. build or allow to be built a letterbox unless it is a low purpose built structure located forward of the dwelling house, compliments the building design and external colour scheme and is located and constructed to Australia Post standards.
- 13. build or allow to be built any retaining walls, other than retaining walls that are tapered to the natural topography and compliment the building design and external colour scheme.

			ORIGINAL SHEET SIZE: A3	SHEET 7
SIVIEC	Digitally signed by Surveyor's Plan Ve 15/09/2015	y: Patrick Rice (SMEC), /ersion (A),	Digitally signed by: Casey City Council, 12/11/2015,	
Melbourne Survey T 9869 0813 F 9869 0901			SPEAR Ref: S074035F	

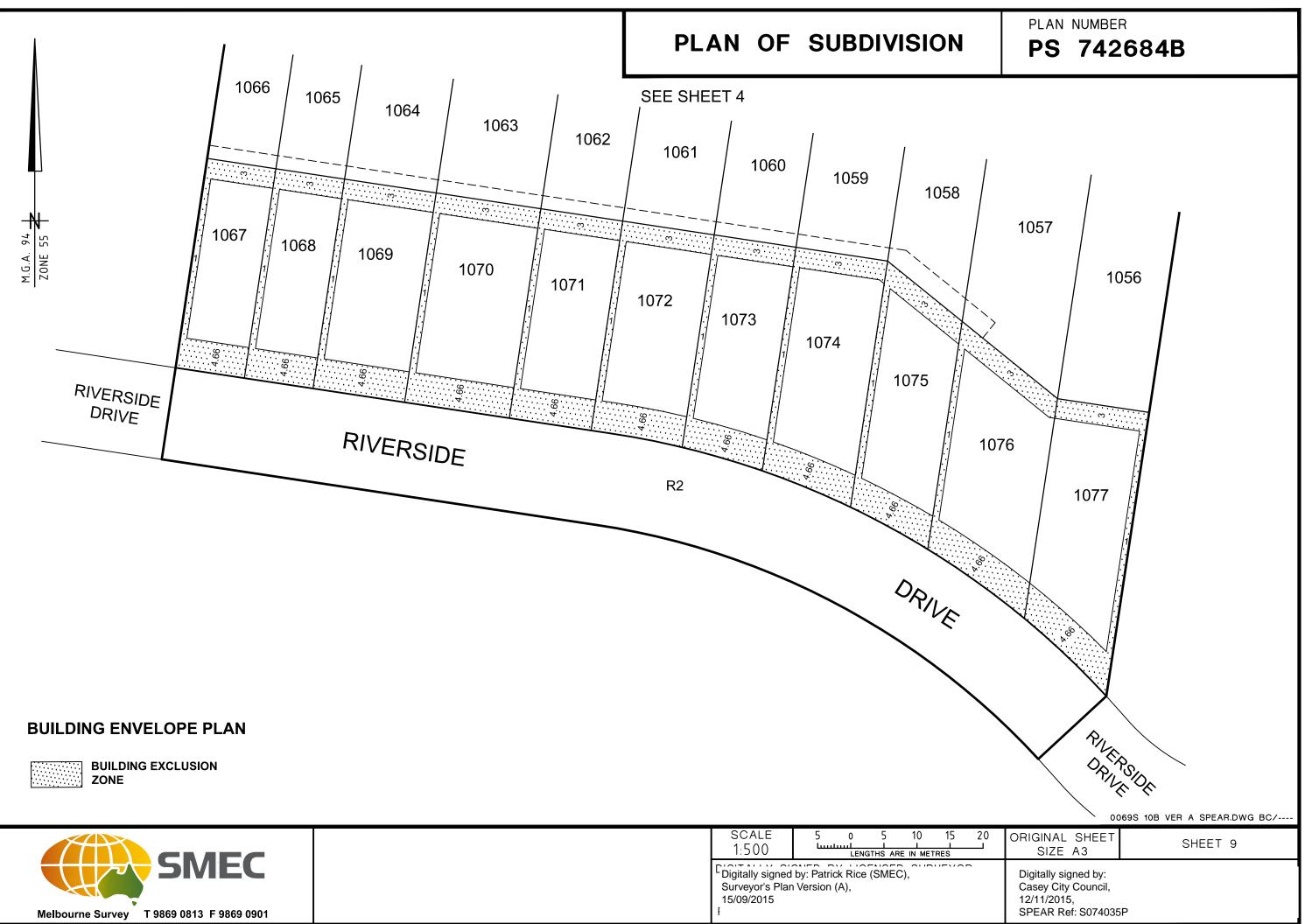
- 14. build or allow to be built a dwelling house which does not, prior to occupation, have constructed at least one roofed and fully enclosed garage of a colour and style which compliments the overall design and external colour scheme of the dwelling house.
- 15. build or allow to be built a garage which:
 - (i) has doors other than panel lift, sectional overhead or tilt;
 - (ii) has a roller door;
- 16. build or allow to be built a carport.
- 17. build or allow to be built any outbuildings more than 20 square metres in area or more than 2.5 metres in height.
- 18. build or allow to be built any outbuildings the design of which is not consistent with the design, colour and material selection of the dwelling house.
- 19. build or allow to be built any meter enclosures other than where the location, design and colour is complimentary to the overall design of the dwelling house.
- 20. build or allow to be built a dwelling house where any exposed plumbing or electrical services are visible from the street.
- 21. commence, carry out, erect, construct or alter any development on the lot without applicable plans and specifications (including finishes schedules) being first prepared and submitted to and approved by Peet and then only in compliance with any condition (consistent with any restrictions effecting the lot) imposed by Peet in respect of that approval.
- 22. fail to fit proper internal window furnishings to windows viewable from public areas within 3 months of occupancy and must not allow or erect sheets, blankets or similar materials for use as internal window furnishings for which window furnishing is not their primary use.
- 23. allow any plant or machinery or any recreation vehicle or commercial motor vehicle, (including without limitation a caravan, boat, box trailer, boat trailer, and car trailer but excluding motor cycle, motor car, motor station wagon or utility or four wheel drive car registered for use on a highway) to be left or parked on the street or on the lot between the building line and the front boundary or on the nature strip or footpath (unless left or parked on the designated driveway or where left or parked during the normal course of business by a visiting tradesperson).
- 24. erect, permit or allow to be erected or to remain erected on the lot any advertisement, hoarding, sign or similar structure and will not permit the lot or any building or buildings constructed thereon to be used for the display of any advertisement, sign or notice provided that this restriction shall not prevent the erection of a signboard that the lot is for sale and shall not prevent the display of the nameplate or light of any medical practitioner, dentist, legal practitioner or other such professional trade or business nameplate.
- 25. allow any building materials to be delivered or stored on the nature strip or anywhere else outside the title boundary of the lot upon which the dwelling house is being constructed and allow any rubbish to remain unsecured on the lot.

The restriction specified in paragraph (21) shall cease to burden any lot on the plan of subdivision with offect from 30, lune 2018

effect from 30 June 2018.

The restrictions specified in paragraphs (1) to (25) (inclusive) other than paragraph (21) shall cease to burden any lot on the plan of subdivision with effect from 25 years from the date of registration of this plan of subdivision.

		ORIGINAL SHEET SIZE: A3 SHEET 8
SMEC	[[] Digitally signed by: Patrick Rice (SMEC), Surveyor's Plan Version (A), 15/09/2015	Digitally signed by: Casey City Council, 12/11/2015,
Melbourne Survey T 9869 0813 F 9869 0901		SPEAR Ref: S074035P



	SCALE 1:500	5 0 5 10 15 20 Lingths are in metres
SIVIEC		ned by: Patrick Rice (SMEC), Plan Version (A),
Melbourne Survey T 9869 0813 F 9869 0901	Ł	

