	PLAN	N OF SU	BDIVISI	ON	STAGE N	0.	LR USE ONLY EDITION		NUMBER 713316W		
•	LOCAT	ION OF LA	AND		С	OUN	CIL CERTIFICAT	ION AN	ID ENDORSEMENT		
PARISH:	LYNDHURST				COUNCIL NAME: CASEY CITY COUNCIL REF:						
TOWNSHIP	:				1. This plan is certified under Section 6 of the Subdivision Act 1988.						
SECTION:					<ol> <li>This plan is certified under Section 11(7) of the Subdivision Act 1988.</li> <li>Date of original certification under Section 6.</li> </ol>						
CROWN ALLOTMENT:					3. This is a statement of compliance issued under Section 21 of the Subdivision Act 1988.						
CROWN PO	ORTION: 17	7 (PART)			OPEN SPACE						
TITLE REFERENCES: Vol. Fol.					(i) A requirement for public open space under Section 18 of the Subdivision Act 1988 has/has not been made.						
LAST PLAN REFERENCE/S: LOT 5028 ON PS 713307X					(ii) The requirement has been satisfied.  (iii) The requirement is to be satisfied in Stage						
	DDRESS: subdivision)	LOT 5019 CO CRANBOURNE		JIT,	Council Delegate Council Seal Date						
MGA Co-ordinates E 346 870 (of approx centre of N 5782 230 land in plan) ZONE 55				Re-certified under Section 11(7) of the Subdivision Act 1988.							
VEST	ING OF RO	DADS AND/OR	RESERVES		Counc	Council Delegate Council Seal Date					
IDENTIF	IER	COUNCIL	/BODY/PERS	ON							
RESERVE RESERVE			SHIRE COUNCIL			NOTATIONS  STAGING This is≠is not a staged subdivision.					
NE SERVE	110.2	CASET	STIME COOKER		Planning permit No.  DEPTH LIMITATION DOES NOT APPLY						
					THIS IS A SPEAR PLAN.						
							AVE BEEN OMITTED FROM				
					BUILDING ENVELOPE PLANS ARE LOCATED WITH INST. PS 713316W.  FOR RESTRICTIONS A & B AFFECTING LOTS 460 TO 465 SEE SHEETS 3 TO 7.						
					TON NESTRI	CHOIVE	A & D ATTECHNO LOTS	400 10 40	J SEE SHEETS J TO T.		
QUARTERS 4C											
0.435ha 6 LOTS						HIS PLA	NN IS <del>∕IS NOT</del> BASED ON SU	RVEY.	0069s.04C.01.dwg MS/BC		
LEGEND /	A-Annurten	nant Easemen	EASEMENT t F-Encumb			R-Enc	cumbering Easement (	Road)	LR USE ONLY		
22 32112	· · · · · · · · · · · · · · · · · · ·	Lance Labornon					amboring Lacomonic (	7.000,	STATEMENT OF COMPLIANCE/ EXEMPTION STATEMENT		
Easement Reference	Purp	oose	Width (Metres)	0	igin L		and Benefited/In Favou	r Of	RECEIVED		
E-1	SEWERAGE		THIS PLAN	THIS PLAN		SOUTH EAST WATER CORPORATION		TION			
E-2	E-2 CARRIAGEWAY		SEE PLAN	PS 713307X		LOTS 354 TO 357 ON PS 713307X		DATE			
							LR USE ONLY				
								PLAN REGISTERED TIME			
									DATE		
						-	Assistant Registrar of Titles  SHEET 1 OF 6 SHEETS				
	<b>X</b>	_ sm	ec	LIOTNOS	בר פוופעבעפר	(DDINIT	) PATRICK RICE		5. 5 5.22.5		
LICENSE					URE DIGIT				DATE		
					0069s-0			L	COUNCIL DELEGATE SIGNATURE		

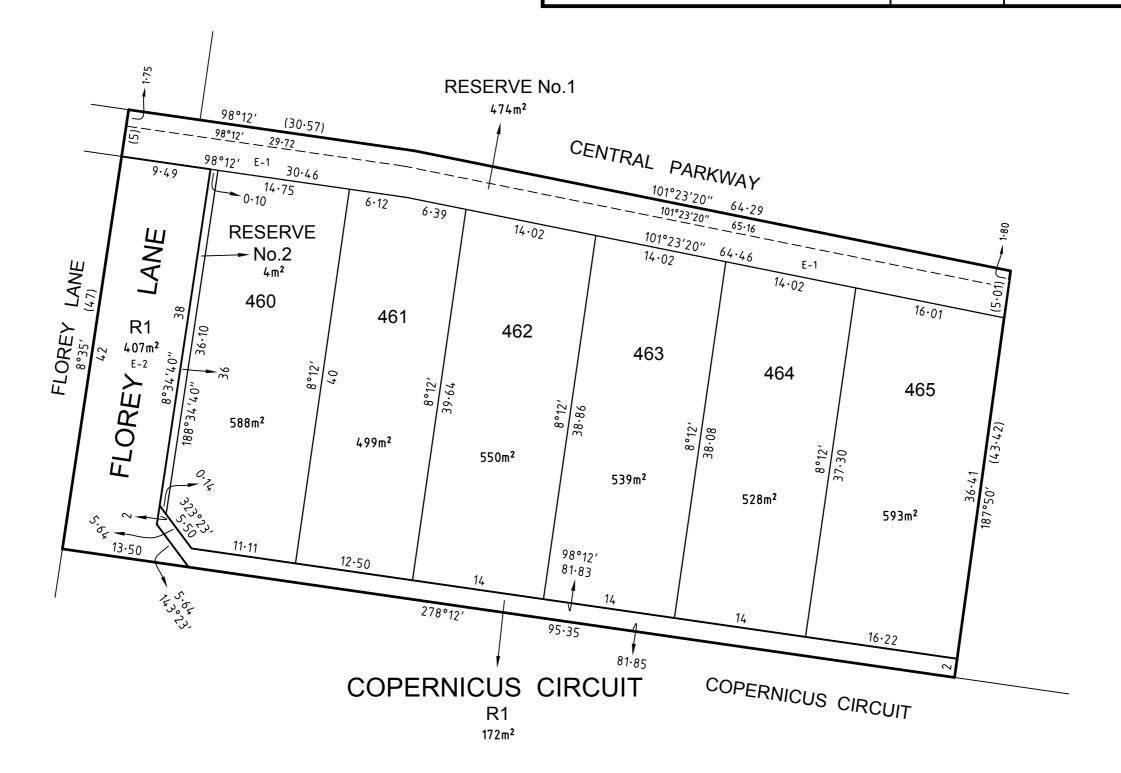
Melbourne Survey T 9869 0813 F 9869 0901

ORIGINAL SHEET SIZE

А3

STAGE No.

PLAN NUMBER
PS 713316W



0069s.04C.02.dwg MS/BC



M.G.A. 94 Z

SCALE

4 0 4 8 12 16 20

LENGTHS ARE IN METRES

ORIGINAL
SCALE SHEET
SIZE
1:400 A3

DATE

DATE

VERSION L

COUNCIL DELEGATE SIGNATURE

STAGE No. PLAN NUMBER
PS 713316W

### **CREATION OF RESTRICTION "A"**

The following restriction is to be created upon registration of Plan of Subdivision No. PS713316W (Plan of Subdivision) by way of a restrictive covenant and as a restriction as defined in the Subdivision Act 1988 (Vic).


BURDENED LOT No.	BENEFITING LOTS
460	461
461	460, 462
462	461, 463
463	462, 464
464	463, 465
465	464

#### **DESCRIPTION OF RESTRICTION**

The registered proprietor or proprietors for the time being of any lot burdened on the Plan of Subdivision must not-

- 1. Except with the written consent of the Responsible Authority, construct, erect or allow construction or erection of any dwelling or garage or any part of any dwelling or garage encroaching in whole or in part into the area indicated by the Building Exclusion Zones as shown on the Building Envelope Plan on Inst. PS 713316W of this Plan of Subdivision unless it is:
  - i) an encroachment by eaves, balconies, bay windows, open verandas, porticos or pergolas by no more than 1.5 metres into the front setback where that setback is greater than 4m
  - ii) an encroachment by eaves, balconies, bay windows, open verandas, porticos or pergolas by no more than 0.6m metres into the side setback.
- 2. build or allow to be built on a lot more than one private dwelling house together with the usual outbuildings.
- build or allow to be built a dwelling house which does not include fittings and connections to the South East
  Water recycled pipeline, as specified by South East Water, to allow toilet flushing and garden irrigation for any
  of the land contained in the Plan of Subdivision.
- 4. build or allow to be built return fencing which is higher than 1.8m or less than 840mm behind the principal building frontage or build or allow to be built side boundary fencing forward of the main front building line or 9 metres from the principal frontage, which is lesser, except where the side boundary forms the rear boundary of an adjacent lot.
- 5. on a corner allotment, build or allow to be built, side boundary fencing on the secondary street frontage which is solid fencing with a transparency of less than 30%, greater than 1.2 metres and which exceeds 40% of the secondary street frontage.
- 6. build or allow to be built a garage which:
  - (i) is setback less than 840mm behind the front wall of the dwelling and a minimium of 5.5 metres from the street;
  - (ii) has an opening more than 40% of the lot width;
- 7. build or allow to be built on Lot 460 fencing on the western boundary that is less than 6 metres from the principal southern frontage of the lot.

The restrictions specified above shall cease to burden any lot on the plan of subdivision with effect from 25 years from the date of registration of this plan of subdivision.



STAGE No. PLAN NUMBER
PS 713316W

## **CREATION OF RESTRICTION "B"**

The following restriction is to be created upon registration of Plan of Subdivision No. PS713316W (Plan of Subdivision) by way of a restrictive covenant and as a restriction as defined in the Subdivision Act 1988 (Vic).

BURDENED LOT No.	BENEFITING LOTS
460	461
461	460, 462
462	461, 463
463	462, 464
464	463, 465
465	464

#### **DESCRIPTION OF RESTRICTION**

Except with the written consent of Peet Cranbourne Syndicate Ltd ('Peet') or in all other instances with the written consent of of each and every registered proprietor of a relevant benefiting lot on the Plan of Subdivision, the registered proprietor or proprietors for the time being of any burdened lot on the Plan of Subdivision **shall not**:

- 1. build or allow to be built a dwelling house which is not constructed:
  - (i) to face the primary street frontage;
  - (ii) with an entry which is visible from the primary street;
  - (iii) with an entry with direct access to the house from the primary street frontage;
  - (iv) with a covered entry feature visible from the street frontage;
  - (v) with a variety of material finishes (minimum of two) on the front facade, with no one material comprising more than 80% of the front facade;
  - (vi) with materials incorporated into the front facade returning a minimum of 840mm along the sides of the house;




0069s.04C.04.dwg MS/BC

SCALE ORIGINAL SCALE SHEET SIZE SIGNATURE DATE DATE COUNCIL DELEGATE SIGNATURE

#### 1. (cont.)

- (vii) with window frame styles, colour and glazing complimenting the overall colour palette of the house;
- (viii) with any windows on each storey on the front facade having matching head and sill heights;
- (ix) with any security doors complimentary to the front facade design;
- (x) with external lighting baffled to minimise light intrusion to adjoining neighbours;
- (xi) cabled and equipped with optic fibre cabling in accordance with the NBN Co In-Home Wiring Guide or as otherwise specified by NBN Co from time to time;
- (xii) with a roof of metal sheeting or roof tiles (which must complement the style of the dwelling house and match (or be very similar to) the approved colour scheme as listed in the Quarters Design Guidelines and, in the case of roof tiles, be low profile terra-cotta or concrete roof tiles or slates or shingles) and at a pitch not less than 22 degrees for a dwelling house;
- (xiii) with gable ends (if any) which are contemporary and have no ornate decorations or period detail;
- (xiv) where on an allotment with eaves, eaves of less than 450mm; and
- (xv) where on a corner allotment, with a front facade designed to address both the primary and secondary street with a similar scheme.
- 2. build or allow to be built a dwelling house with an identical facade to another dwelling house, unless such dwelling house is separated by a minimum of three dwelling houses in each direction.
- 3. build or allow to be built a dwelling house which is of a period reproduction style.
- 4. build or allow to be built a dwelling house with a full face brick facade.
- 5. build or allow to be built a dwelling house containing tinted windows or any leadlight or stained glass features.
- 6. build or allow to be built a dwelling house, including outbuildings, with external antennas or satellite dishes that are visible from the street, unless not practicable.
- 7. on a corner allotment, build or allow to be built, side boundary fencing on the secondary street frontage other than the Quarters Premium fencing as detailed in the Quarters Building Design Guidelines.
- 8. build or allow to be built a front fence.
- 9. build or allow to be built, side and rear boundary fencing which is higher than 1.8m.
- 10. build or allow to be built a dwelling house on a lot with an area greater than 300m without making provision for the planting of a canopy tree of an appropriate species within either the front setback or rear yard, to the satisfaction of Casey City Council.
- 11. build or allow to be built more than one driveway on a lot, which driveway must not:
  - (i) cover more than 40% of the overall area of the front yard;
  - (ii) be set less than 300mm off any side boundary;
  - (iii) be circular;
  - (iv) be built from any material other than pavers, exposed aggregate or coloured concrete;
  - (v) be a colour that does not compliment the building;
  - (vi) be constructed other than in accordance with specifications detailed by Casey City Council.
- 12. build or allow to be built a letterbox unless it is a low purpose built structure located forward of the dwelling house, compliments the building design and external colour scheme and is located and constructed to Australia Post standards.
- 13. build or allow to be built any retaining walls, other than retaining walls that are tapered to the natural topography and compliment the building design and external colour scheme.




STAGE No.	PLAN NUMBER
	PS 713316W

- 14. build or allow to be built a dwelling house which does not, prior to occupation, have constructed at least one roofed and fully enclosed garage of a colour and style which compliments the overall design and external colour scheme of the dwelling house.
- 15. build or allow to be built a garage which:
  - (i) has doors other than panel lift, sectional overhead or tilt;
  - (ii) has a roller door:
- 16. build or allow to be built a carport.
- 17. build or allow to be built any outbuildings more than 20 square metres in area or more than 2.5 metres in height.
- 18. build or allow to be built any outbuildings the design of which is not consistent with the design, colour and material selection of the dwelling house.
- 19. build or allow to be built any meter enclosures other than where the location, design and colour is complimentary to the overall design of the dwelling house.
- 20. build or allow to be built a dwelling house where any exposed plumbing or electrical services are visible from the street.
- 21. commence, carry out, erect, construct or alter any development on the lot without applicable plans and specifications (including finishes schedules) being first prepared and submitted to and approved by Peet and then only in compliance with any condition (consistent with any restrictions effecting the lot) imposed by Peet in respect of that approval.
- 22. fail to fit proper internal window furnishings to windows viewable from public areas within 3 months of occupancy and must not allow or erect sheets, blankets or similar materials for use as internal window furnishings for which window furnishing is not their primary use.
- 23. allow any plant or machinery or any recreation vehicle or commercial motor vehicle, (including without limitation a caravan, boat, box trailer, boat trailer, and car trailer but excluding motor cycle, motor car, motor station wagon or utility or four wheel drive car registered for use on a highway) to be left or parked on the street or on the lot between the building line and the front boundary or on the nature strip or footpath (unless left or parked on the designated driveway or where left or parked during the normal course of business by a visiting tradesperson).
- 24. erect, permit or allow to be erected or to remain erected on the lot any advertisement, hoarding, sign or similar structure and will not permit the lot or any building or buildings constructed thereon to be used for the display of any advertisement, sign or notice provided that this restriction shall not prevent the erection of a signboard that the lot is for sale and shall not prevent the display of the nameplate or light of any medical practitioner, dentist, legal practitioner or other such professional trade or business nameplate.
- 25. allow any building materials to be delivered or stored on the nature strip or anywhere else outside the title boundary of the lot upon which the dwelling house is being constructed and allow any rubbish to remain unsecured on the lot.

The restriction specified in paragraph (21) shall cease to burden any lot on the plan of subdivision with effect from 30 June 2018.

The restrictions specified in paragraphs (1) to (25) (inclusive) other than paragraph (21) shall cease to burden any lot on the plan of subdivision with effect from 25 years from the date of registration of this plan of subdivision.

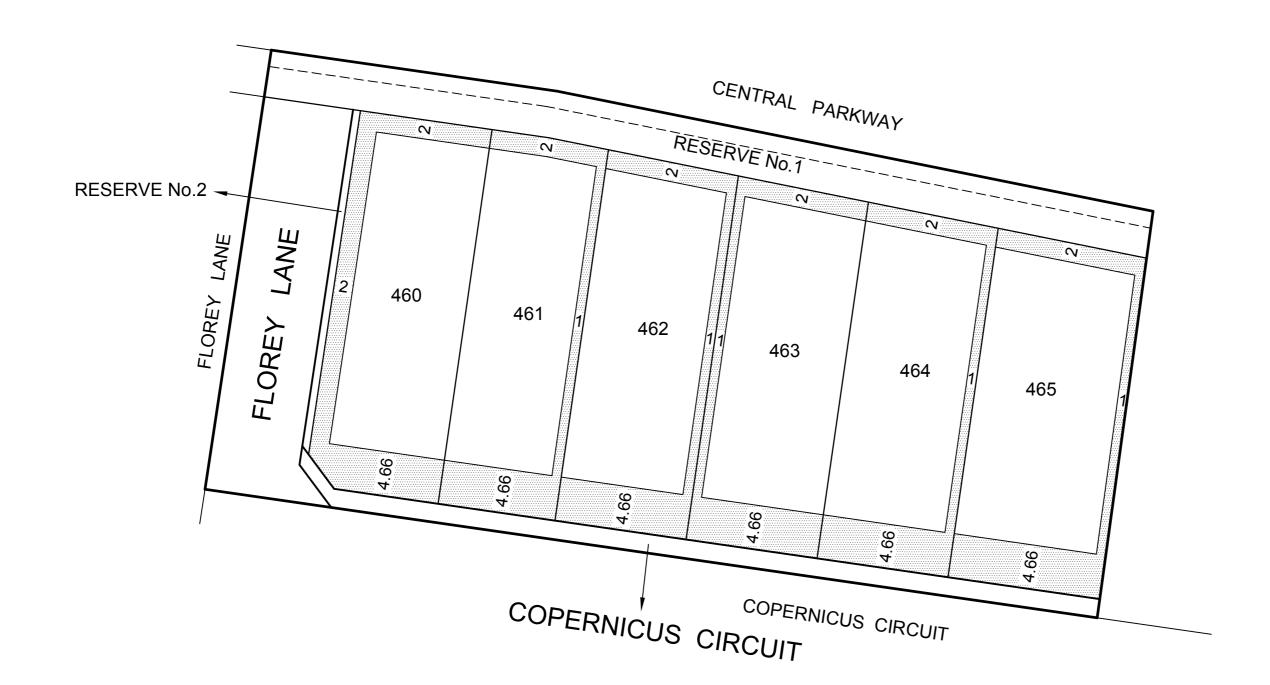


# **BUILDING ENVELOPE PLAN**



PLAN NUMBER

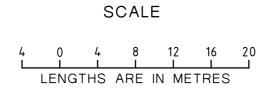
PS 713316W



BUILDING EXCLUSION ZONE

0069s.04C.07.dwg MS/BC







SIGNATURE DA REF 00695-04C VE

DATE

VERSION L

SHEET 1 OF 1

COUNCIL DELEGATE SIGNATURE