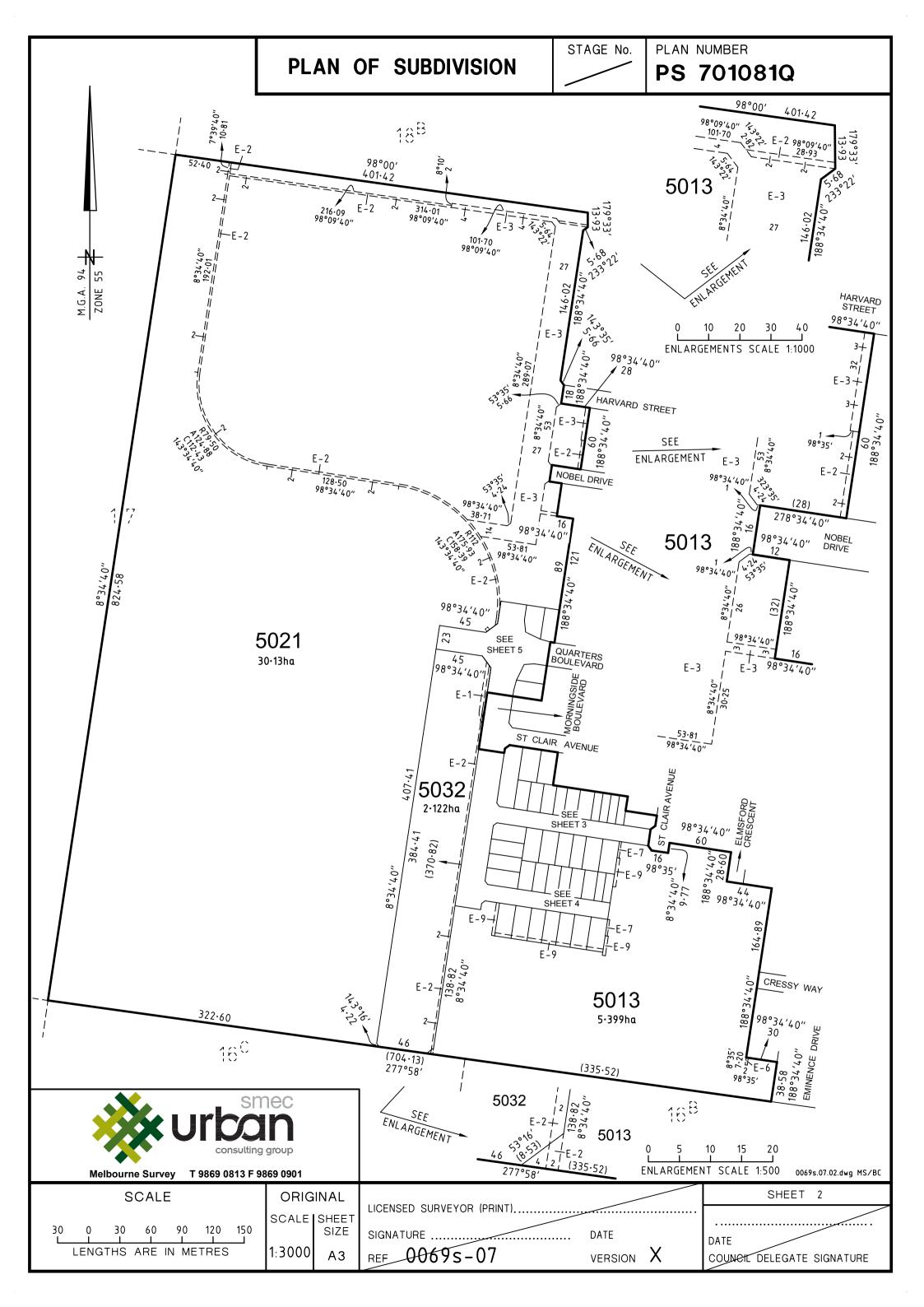
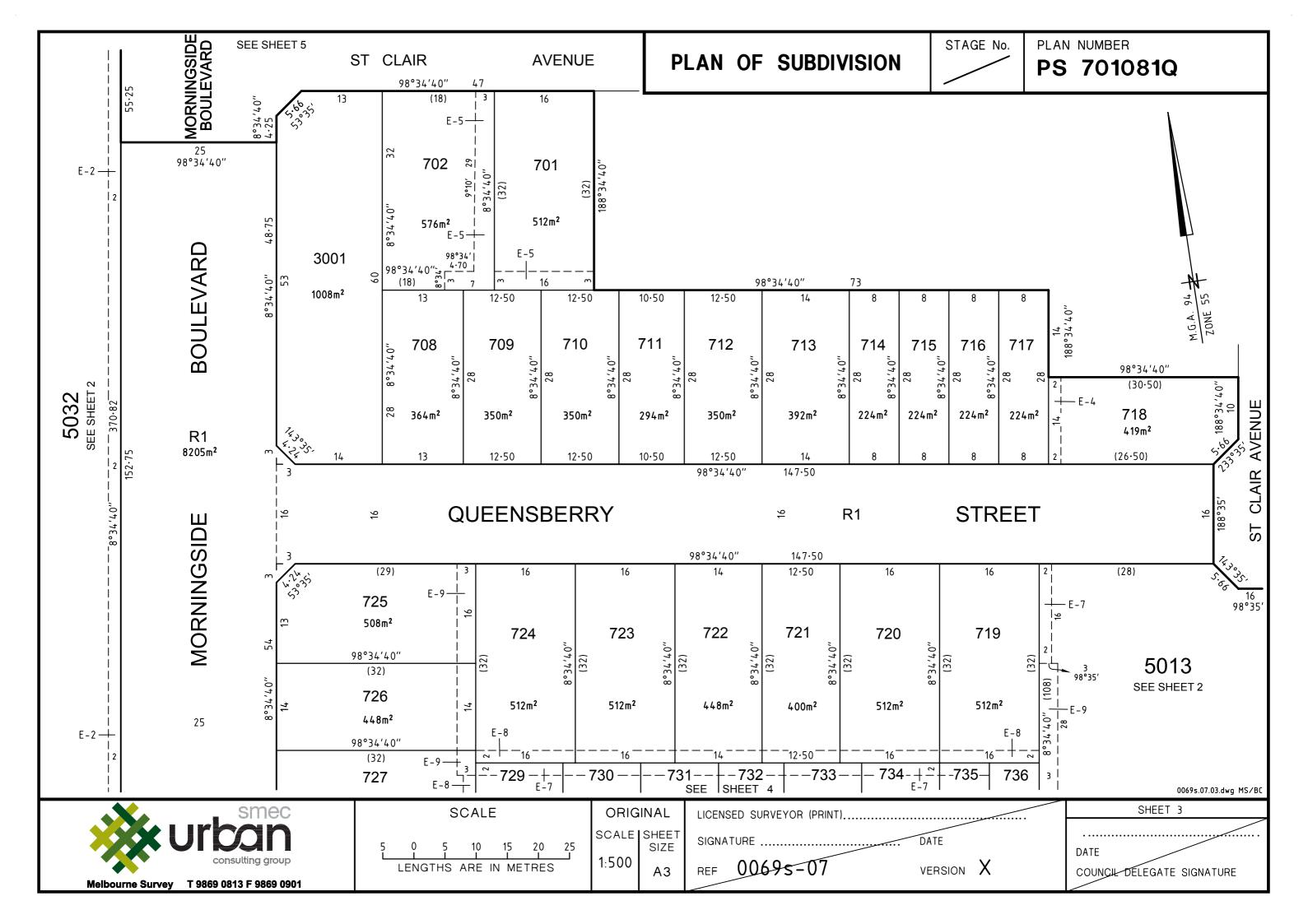
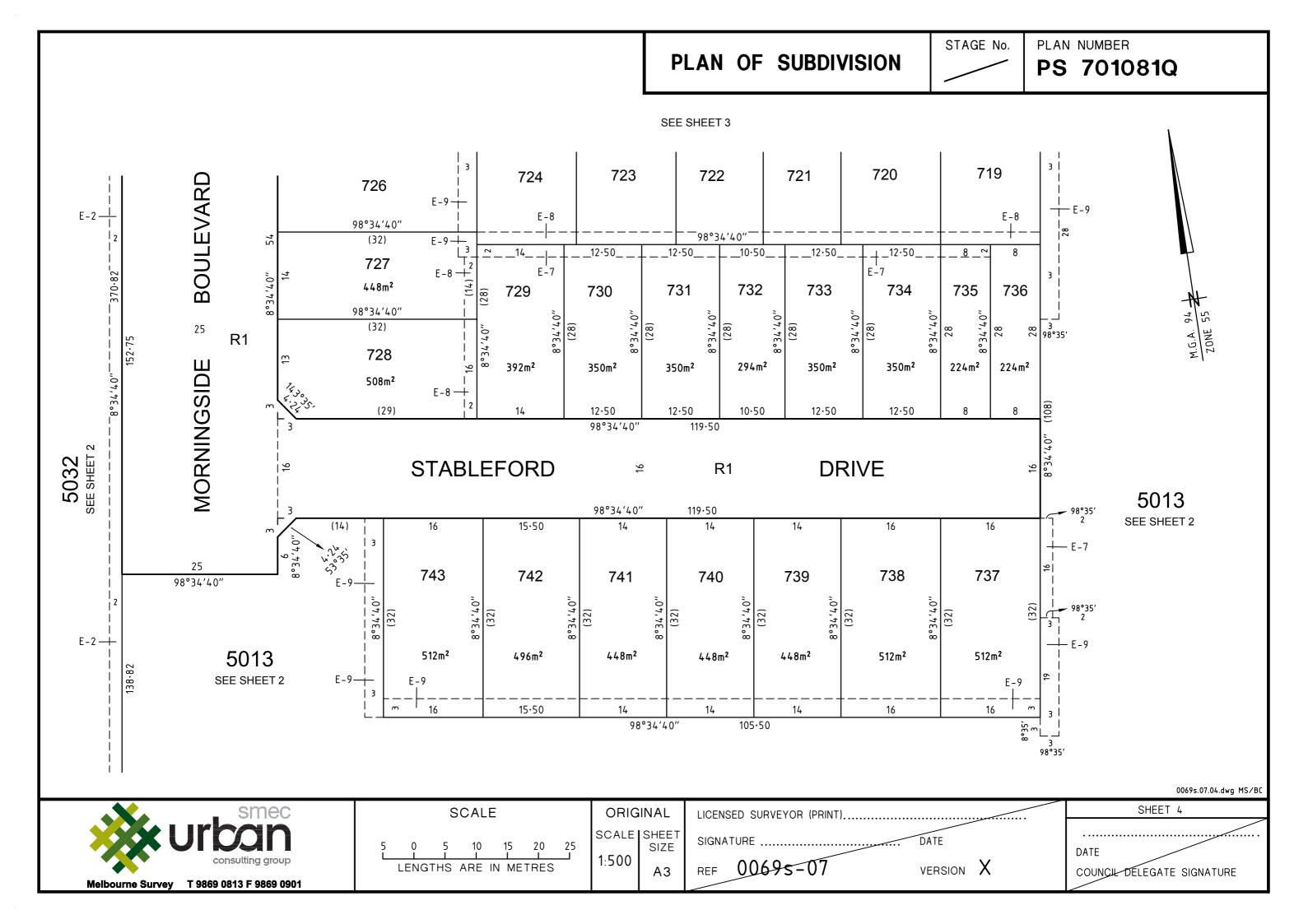
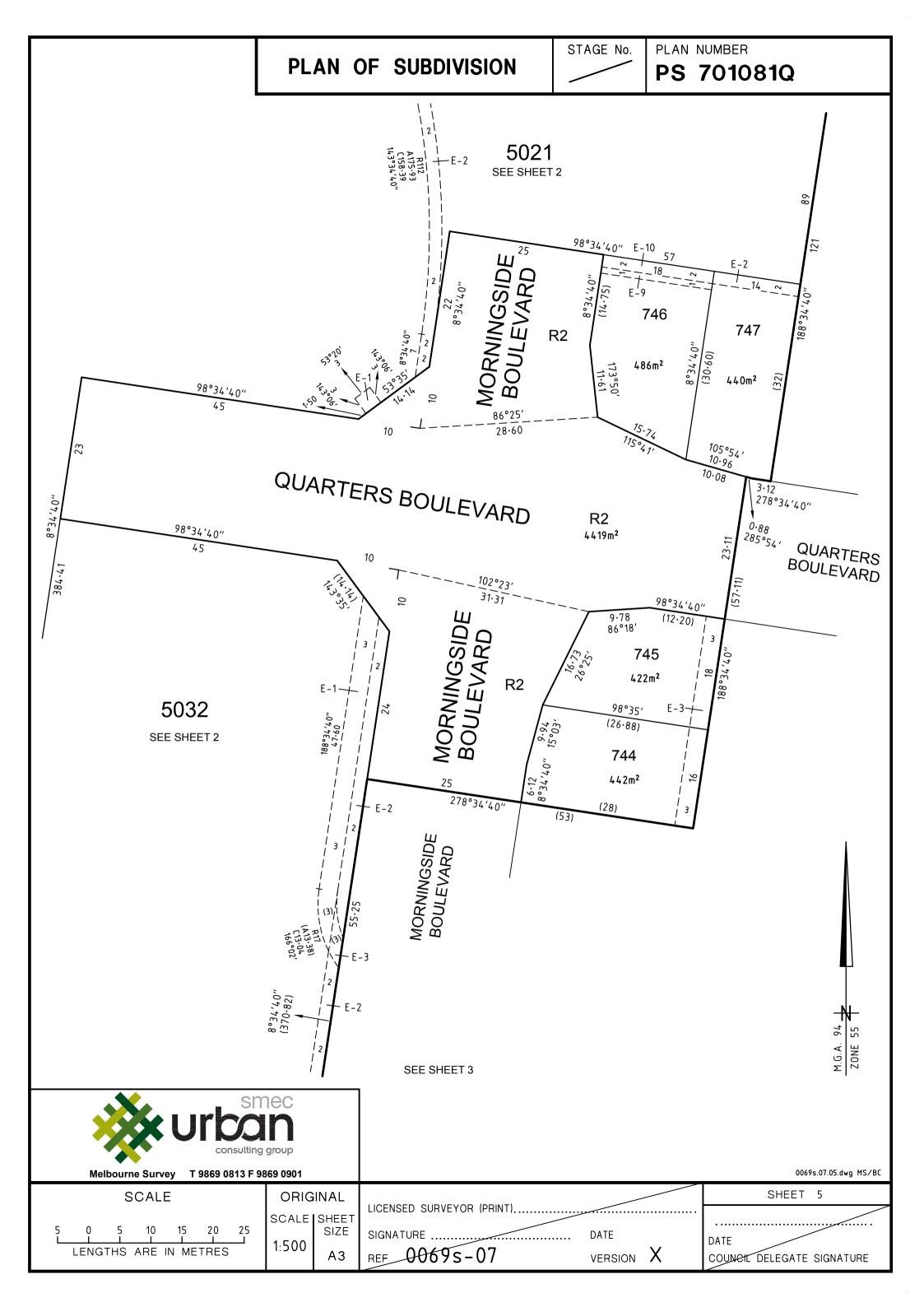
	PLAI	N OF SU	BDIVISI	ON	STAGE N	No.	LR USE ONLY		PLAN NUMBER PS 701081Q
	LOCAT	TION OF LA	ND		С	OUN	CIL CERTIF	FICATION	I AND ENDORSEMENT
PARISH:	: LYNDHURST				COUNCIL NAME: CASEY CITY COUNCIL REF:				REF:
TOWNS	HIP:				1. This plan is certified under Section 6 of the Subdivision Act 1988.				
SECTIO	N:				2. This plan is certified under Section 11(7) of the Subdivision Act 1988. Date of original certification under Section 6.				
CROWN	ALLOTMENT:				3. This is a statement of compliance issued under Section 21 of the Subdivision Act 1988.				
CROWN	PORTION: 1	7 (PART)			OPEN SPACE				
TITLE R	EFERENCES:	Vol. Fo	ol.		(i) A requirement for public open space under Section 18 of the Subdivision Act 1988 has/has not been made.				
LAST P		E/S: PS 64431	l. 364 2N (LOT 5011 7K (LOT 5001		(ii) The requirement has been satisfied. (iii) The requirement is to be satisfied in Stage				
	. ADDRESS: e of subdivision)	135S EVANS CRANBOURNE			Council Delegate Council Seal Date				
	o-ordinates rox centre of plan)	E 346580 N 5781690 ZONE 55			Re-certified under Section 11(7) of the Subdivision Act 1988. Council Delegate				
VE	ESTING OF RO	DADS AND/OR	RESERVES			cil Sea			
	ITIFIER		BODY/PERS					NOTATI	ONE
	AD R1 AD R2		CITY COUNCIL		STAGING This is/is not a staged subdivision. Planning permit No.				ONS
QUARTERS 7 3.064ha 42 LOTS EASEMENT INFOR			LRS USE CIVLY						
LEGEND	A-Appurter	nant Easement	E-EncumI	bering E	asement	R-End	cumbering Eas	ement (Roa	STATEMENT OF COMPLIANCE/ EXEMPTION STATEMENT
Easement Reference	Puri	pose	Width (Metres)	0	rigin	L	and Benefited/I	n Favour O	
		SEE SHE		- FA ^S	SEMENT	DET	AILS		DATE LR USE ONLY PLAN REGISTERED TIME
		SEE SHE						CK RICE	Assistant Registrar of Titles SHEET 1 OF 10 SHEETS
SIGNA CONSULTING GROUP			SIGNAT	SED SURVEYOR (PRINT)			DATE COUNCIL DELEGATE SIGNATURE ORIGINAL SHEET SIZE A3		
INICIDOUTTIC SULVEY 1 3003 USTS F 3003 USUT				<u> </u>					STRUME SHEET SIZE //S









STAGE No.

PLAN NUMBER

PS 701081Q

EASEMENT REFERENCE	PURPOSE	WIDTH (Metres)	ORIGIN	LAND BENEFITED/IN FAVOUR OF
E-1	DRAINAGE	SEE PLAN	PS 637677K	CASEY CITY COUNCIL
E-2	SEWERAGE	SEE PLAN	PS 637677K	SOUTH EAST WATER LTD
E-3	DRAINAGE SEWERAGE	SEE PLAN SEE PLAN	PS 637677K PS 637677K	CASEY CITY COUNCIL SOUTH EAST WATER LTD
E-4	SEWERAGE	SEE PLAN	PS 644311Q	SOUTH EAST WATER CORPORATION
E-5	DRAINAGE SEWERAGE	SEE PLAN SEE PLAN	THIS PLAN THIS PLAN	CASEY CITY COUNCIL SOUTH EAST WATER CORPORATION
E-6	SEWERAGE	SEE PLAN	PS 644312N	SOUTH EAST WATER CORPORATION
E-7	DRAINAGE	SEE PLAN	THIS PLAN	CASEY CITY COUNCIL
E-8	SEWERAGE	SEE PLAN	THIS PLAN	SOUTH EAST WATER CORPORATION
E-9	DRAINAGE SEWERAGE	SEE PLAN SEE PLAN	THIS PLAN THIS PLAN	CASEY CITY COUNCIL SOUTH EAST WATER CORPORATION
E-10	SEWERAGE DRAINAGE	SEE PLAN SEE PLAN	PS 637677K THIS PLAN	SOUTH EAST WATER LTD CASEY CITY COUNCIL



0069s.07.06.dwg MS/BC

SCALE LENGTHS ARE IN METRES

ORIGINAL SCALE SHEET SIZE

А3

LICENSED SURVEYOR (PRINT)..... SIGNATURE REF 00695-07

DATE version X

SHEET 6 COUNCIL DELEGATE SIGNATURE

STAGE No.

PLAN NUMBER

PS 701081Q

CREATION OF RESTRICTION "A"

The following restriction is to be created upon registration of Plan of Subdivision No. PS701081Q (Plan of Subdivision) by way of a restrictive covenant and as a restriction as defined in the Subdivision Act 1988 (Vic).

BURDENED LOT No.	BENEFITING LOTS
701	702, 709, 710
702	701, 708, 709
708	702, 709
709	701, 702, 709, 710
710	701, 709, 711
711	710, 712
712	711, 713
713	712, 714
718	717
719	720, 735
720	719, 721, 733, 734
721	720, 722, 732, 733
722	721, 723, 731, 732
723	722, 724, 730, 731
724	723, 725, 726, 727, 729, 730
725	724, 726
726	724, 725, 727
727	726, 728, 729


BURDENED LOT No.	BENEFITING LOTS		
728	727, 729		
729	724, 727, 728		
730	723, 724, 729, 731		
731	722, 723, 730, 732		
732	721, 722, 731, 733		
733	720, 721, 732, 734		
734	720, 733, 735		
737	738		
738	737, 739		
739	738, 740		
740	739, 741		
741	740, 742		
742	741, 743		
743	742		
744	745		
745	744		
746	747		
747	746		

DESCRIPTION OF RESTRICTION

The registered proprietor or proprietors for the time being of any lot burdened on the Plan of Subdivision except in the case of a Lot with an area less than 250m² **shall not** -

- 1. Except with the written consent of the Responsible Authority, construct, erect or allow construction or erection of any dwelling or garage or any part of any dwelling or garage encroaching in whole or in part into the area indicated by the Building Exclusion Zones as shown on the Building Envelope Plan on Inst. PS 701081Q of this Plan of Subdivision unless it is:
 - i) an encroachment by eaves, balconies, bay windows, open verandas, porticos or pergolas by no more than 1.5 metres into the front setback where that setback is greater than 4m
 - ii) an encroachment by eaves, balconies, bay windows, open verandas, porticos or pergolas by no more than 0.6m metres into the side setback
- 2. build or allow to be built on a lot more than one private dwelling house together with the usual outbuildings.
- 3. build or allow to be built a dwelling house which does not include fittings and connections to the South East Water recycled pipeline, as specified by South East Water, to allow toilet flushing and garden irrigation for any of the land contained in the Plan of Subdivision.
- 4. build or allow to be built return fencing which is higher than 1.8m or less than 840mm behind the principal building frontage or build or allow to be built side boundary fencing forward of the main front building line or 9 metres from the principal frontage, which is lesser, except where the side boundary forms the rear boundary of an adjacent lot.
- 5. on a corner allotment, build or allow to be built, side boundary fencing on the secondary street frontage which is solid fencing with a transparency of less than 30%, greater than 1.2 metres and which exceeds 40% of the secondary street frontage.
- 6. build or allow to be built a garage which:
 - (i) is setback less than 840mm behind the front wall of the dwelling and a minimum of 5.5 metres from the street;
 - (ii) has an opening more than 40% of the lot width;

The restrictions specified above shall cease to burden any lot on the plan of subdivision with effect from 25 years from the date of registration of this plan of subdivision.



STAGE No.

PLAN NUMBER

PS 701081Q

CREATION OF RESTRICTION "B"

The following restriction is to be created upon registration of Plan of Subdivision No. 701081Q (Plan of Subdivision) by way of a restrictive covenant and as a restriction as defined in the Subdivision Act 1988 (Vic).

BURDENED LOT No.	BENEFITING LOTS
701	702, 709, 710
702	701, 708, 709
708	702, 709
709	701, 702, 709, 710
710	701, 709, 711
711	710, 712
712	711, 713
713	712, 714
714	713, 715
715	714, 716
716	715, 717
717	716, 718
718	717
719	720, 735
720	719, 721, 733, 734
721	720, 722, 732, 733
722	721, 723, 731, 732
723	722, 724, 730, 731
724	723, 725, 726, 727, 729, 730
725	724, 726
726	724, 725, 727

BURDENED LOT No.	BENEFITING LOTS		
727	726, 728, 729		
728	727, 729		
729	724, 727, 728		
730	723, 724, 729, 731		
731	722, 723, 730, 732		
732	721, 722, 731, 733		
733	720, 721, 732, 734		
734	720, 733, 735		
735	719, 734, 736		
736	719, 735		
737	738		
738	737, 739		
739	738, 740		
740	739, 741		
741	740, 742		
742	741, 743		
743	742		
744	745		
745	744		
746	747		
747	746		

DESCRIPTION OF RESTRICTION

Except with the written consent of Peet Cranbourne Syndicate Ltd ('Peet') or in all other instances the with the written consent of each and every registered proprietor of a relevant benefiting lot on the Plan of Subdivision, the registered proprietor or proprietors for the time being of any burdened lot on the Plan of Subdivision shall not:

- build or allow to be built a dwelling house which is not constructed:
 - to face the primary street frontage;
 - with an entry which is visible from the primary street; (ii)
 - with an entry with direct access to the house from the primary street frontage;
 - with a covered entry feature visible from the street frontage;
 - with a variety of material finishes (minimum of two) on the front facade, with no one material comprising more than 80% of the front facade;
 - with materials incorporated into the front facade returning a minimum of 840mm along the sides of the house;



0069s.07.08.dwg MS/BC

ORIGINAL SCALE

SCALE | SHEET SIZE А3


LICENSED SURVEYOR (PRINT). SIGNATURE REF 00695-07

VERSION X

SHEET 8 COUNCIL DELEGATE SIGNATURE

1. (cont.)

- (vii) with window frame styles, colour and glazing complimenting the overall colour palette of the house;
- (viii) with any windows on each storey on the front facade having matching head and sill heights;
- (ix) with any security doors complimentary to the front facade design;
- (x) with external lighting baffled to minimise light intrusion to adjoining neighbours;
- (xi) cabled and equipped with optic fibre cabling in accordance with the NBN Co In-Home Wiring Guide or as otherwise specified by NBN Co from time to time;
- (xii) with a roof of metal sheeting or roof tiles (which must complement the style of the dwelling house and match (or be very similar to) the approved colour scheme as listed in the Quarters Design Guidelines and, in the case of roof tiles, be low profile terra-cotta or concrete roof tiles or slates or shingles) and at a pitch not less than 22 degrees for a dwelling house;
- (xiii) with gable ends (if any) which are contemporary and have no ornate decorations or period detail;
- (xiv) where on an allotment with eaves, eaves of less than 450mm; and
- (xv) where on a corner allotment, with a front facade designed to address both the primary and secondary street with a similar scheme.
- 2. build or allow to be built a dwelling house except for Lots 714 to 717, 735 and 736 with an identical facade to another dwelling house, unless such dwelling house is separated by a minimum of three dwelling houses in each direction.
- 3. build or allow to be built a dwelling house which is of a period reproduction style.
- 4. build or allow to be built a dwelling house with a full face brick facade.
- 5. build or allow to be built a dwelling house containing tinted windows or any leadlight or stained glass features.
- 6. build or allow to be built a dwelling house, including outbuildings, with external antennas or satellite dishes that are visible from the street, unless not practicable.
- 7. on a corner allotment, build or allow to be built, side boundary fencing on the secondary street frontage other than the Quarters Premium fencing as detailed in the Quarters Building Design Guidelines.
- 8. build or allow to be built a front fence.
- 9. build or allow to be built, side and rear boundary fencing which is higher than 1.8m.
- 10. build or allow to be built a dwelling house on a lot with an area greater than 300m without making provision for the planting of a canopy tree of an appropriate species within either the front setback or rear yard, to the satisfaction of Casey City Council.
- 11. build or allow to be built more than one driveway on a lot, which driveway must not:
 - (i) cover more than 40% of the overall area of the front yard;
 - (ii) be set less than 300mm off any side boundary;
 - (iii) be circular;
 - (iv) be built from any material other than pavers, exposed aggregate or coloured concrete;
 - (v) be a colour that does not compliment the building;
 - (vi) be constructed other than in accordance with specifications detailed by Casey City Council.
- 12. build or allow to be built a letterbox unless it is a low purpose built structure located forward of the dwelling house, compliments the building design and external colour scheme and is located and constructed to Australia Post standards.
- 13. build or allow to be built any retaining walls, other than retaining walls that are tapered to the natural topography and compliment the building design and external colour scheme.



STAGE No.		
	PS	701081C

- 14. build or allow to be built a dwelling house which does not, prior to occupation, have constructed at least one roofed and fully enclosed garage of a colour and style which compliments the overall design and external colour scheme of the dwelling house.
- 15. build or allow to be built a garage which:
 - (i) has doors other than panel lift, sectional overhead or tilt;
 - (ii) has a roller door;
- 16. build or allow to be built a carport.
- 17. build or allow to be built any outbuildings more than 20 square metres in area or more than 2.5 metres in height.
- 18. build or allow to be built any outbuildings the design of which is not consistent with the design, colour and material selection of the dwelling house.
- 19. build or allow to be built any meter enclosures other than where the location, design and colour is complimentary to the overall design of the dwelling house.
- 20. build or allow to be built a dwelling house where any exposed plumbing or electrical services are visible from the street.
- 21. commence, carry out, erect, construct or alter any development on the lot without applicable plans and specifications (including finishes schedules) being first prepared and submitted to and approved by Peet and then only in compliance with any condition (consistent with any restrictions effecting the lot) imposed by Peet in respect of that approval.
- 22. fail to fit proper internal window furnishings to windows viewable from public areas within 3 months of occupancy and must not allow or erect sheets, blankets or similar materials for use as internal window furnishings for which window furnishing is not their primary use.
- 23. allow any plant or machinery or any recreation vehicle or commercial motor vehicle, (including without limitation a caravan, boat, box trailer, boat trailer, and car trailer but excluding motor cycle, motor car, motor station wagon or utility or four wheel drive car registered for use on a highway) to be left or parked on the street or on the lot between the building line and the front boundary or on the nature strip or footpath (unless left or parked on the designated driveway or where left or parked during the normal course of business by a visiting tradesperson).
- 24. erect, permit or allow to be erected or to remain erected on the lot any advertisement, hoarding, sign or similar structure and will not permit the lot or any building or buildings constructed thereon to be used for the display of any advertisement, sign or notice provided that this restriction shall not prevent the erection of a signboard that the lot is for sale and shall not prevent the display of the nameplate or light of any medical practitioner, dentist, legal practitioner or other such professional trade or business nameplate.
- 25. allow any building materials to be delivered or stored on the nature strip or anywhere else outside the title boundary of the lot upon which the dwelling house is being constructed and allow any rubbish to remain unsecured on the lot.

The restriction specified in paragraph (21) shall cease to burden any lot on the plan of subdivision with effect from 30 June 2018.

The restrictions specified in paragraphs (1) to (25) (inclusive) other than paragraph (21) shall cease to burden any lot on the plan of subdivision with effect from 25 years from the date of registration of this plan of subdivision.

